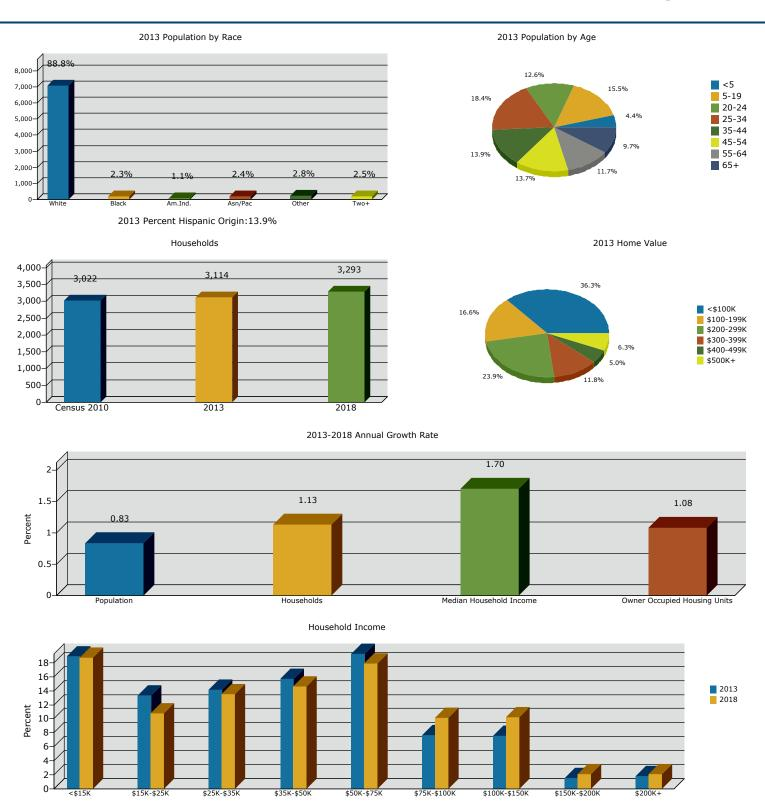


Graphic Profile

W 10th Ave & Johnson Rd, Golden, Colorado, 80401 Ring: 1 mile radius

Latitude: 39.72967 Longitude: -105.19858



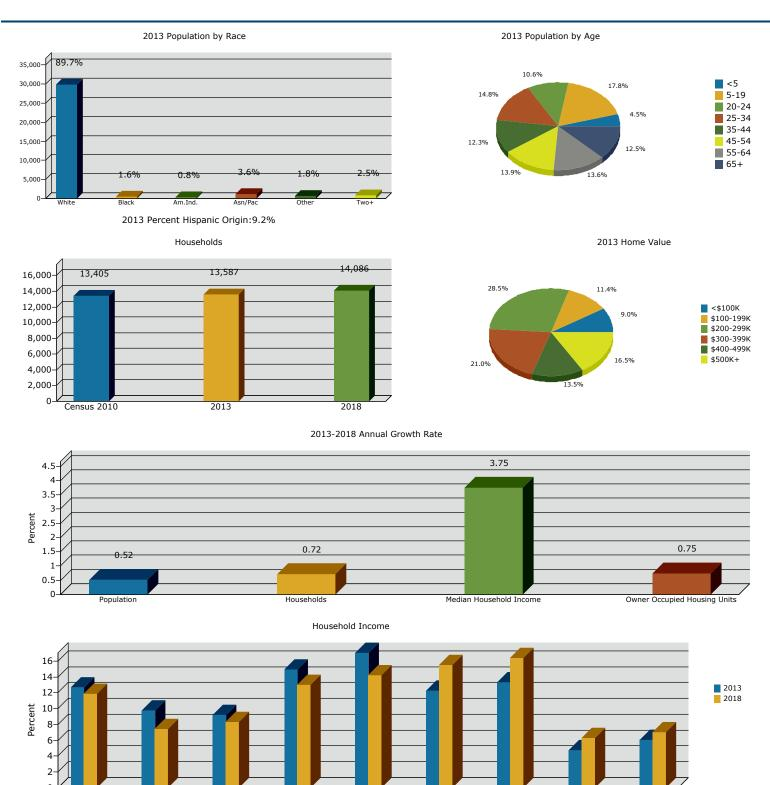
Source: U.S. Census Bureau, Census 2010 Summary File 1. Esri forecasts for 2013 and 2018.



Graphic Profile

W 10th Ave & Johnson Rd, Golden, Colorado, 80401 Ring: 3 mile radius

Latitude: 39.72967 Longitude: -105.19858



Source: U.S. Census Bureau, Census 2010 Summary File 1. Esri forecasts for 2013 and 2018.

\$75K-\$100K

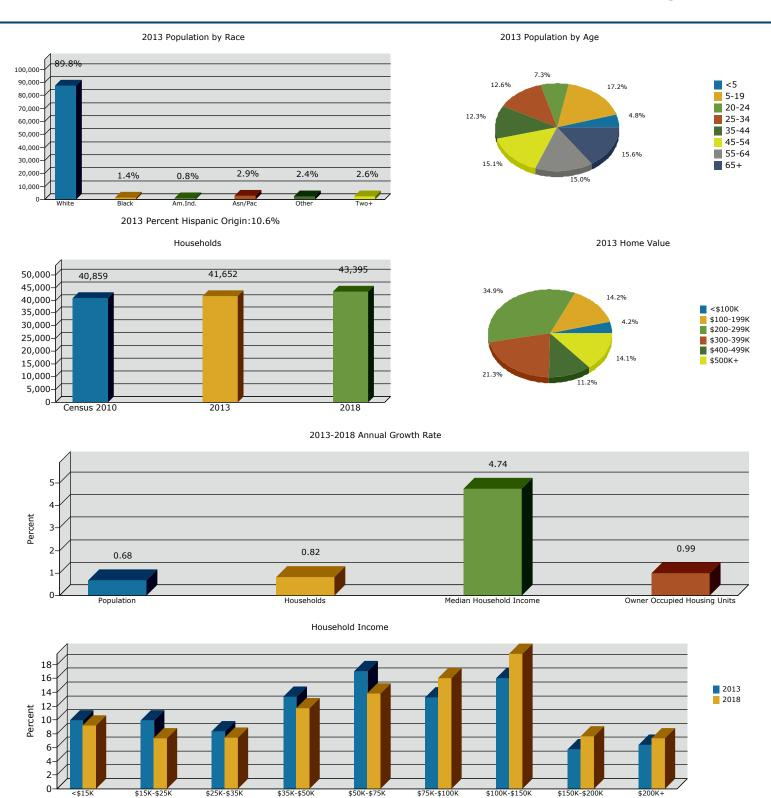
\$100K-\$150K



Graphic Profile

W 10th Ave & Johnson Rd, Golden, Colorado, 80401 Ring: 5 mile radius

Latitude: 39.72967 Longitude: -105.19858



Source: U.S. Census Bureau, Census 2010 Summary File 1. Esri forecasts for 2013 and 2018.